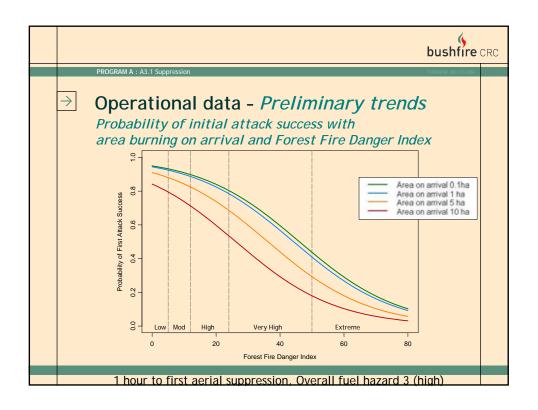
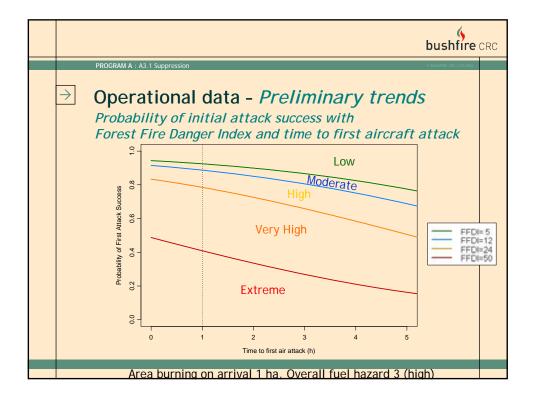
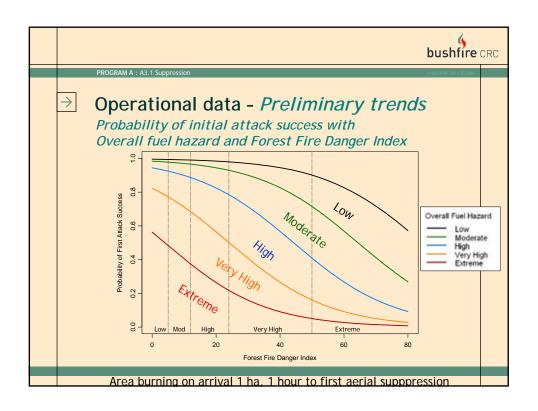


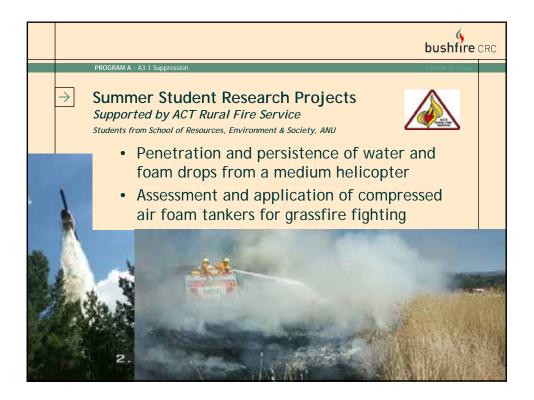
	bushfire	RC
	PROGRAM A : A3.1 Suppression esume circuito 2006	
-	Operational data - Preliminary model	
	Forest FDI Fuel types	
	 Forest, woodland, scrub, heath, etc. 	
	Initial attack success	
	Containment in <8 hours	
	 Binary data (success/ failure) 	
	Significant factors for inclusion:	
	Area burnt on arrival	
	Forest Fire Danger Index	
	Overall fuel hazard	
	Time between detection and first aerial suppression	
	Draft model data still being collected	











	bushfire crc	
	PROGRAM A : A3.1 Suppression e Busines cercitro 2006	
\rightarrow	Experimental Work	
•	 Tasmania (Tasmania Fire Service) Build on work of 2005 suppression experiment in stubble fuels Site in tall Eucalypt forest, East coast of Tasmania Type 2 (medium) helicopter Investigate line holding/ building capacity without ground support and intensity of fire extinguished Rained out in 2006, but carry over to Jan/ Feb 2007 Other sites WA? NSW? Investigating suppressants (including gels) Fixed wing bombers and Type 2 (medium) helicopters 	